Overview of winter air quality in Pokhara Valley, Nepal during airborne measurements

Pravash Tiwari¹, Ashish Singh², Erika von Schneidemesser¹, Wolfgang Junkermann³, Maheswar Rupakheti¹, M.G. Lawrence¹

¹Institute for Advanced Sustainability Studies, Potsdam, Germany

²Department of Soil, water and climate, University of Minnesota, Twin Cities, MN, U.S.A

³Institute of Meteorology and Climate Research, Garmisch-Partenkirchen, Germany

Background and Motivation

Pokhara Valley(PV), is the second largest metropolitan city of Nepal situated in the foothill of Himalayas. No previous study has been carried out studying the potential source areas (PSAs) contributing to PM pollution over the Valley using **Potential Source Contribution** Function (PSCF) and Concentration-Weighted Trajectory (CWT) approach.



Study Goals

The study was conducted over the Valley with an aim to understand the air pollution scenario during winter and to provide support to the airborne campaign. The study also intends to identify PSAs contributing to PM_{2.5} pollution over the Valley.

DATA AND ANALYSIS



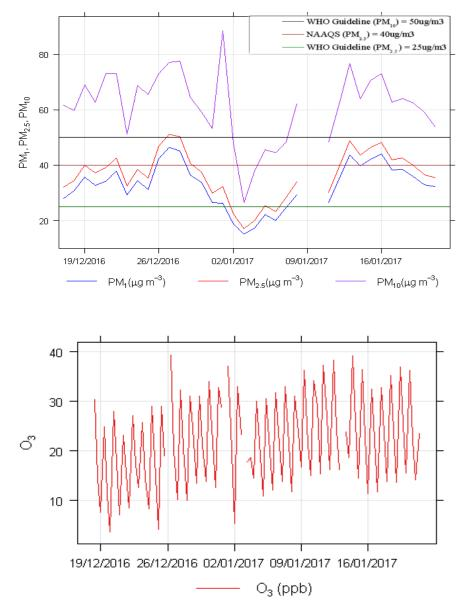




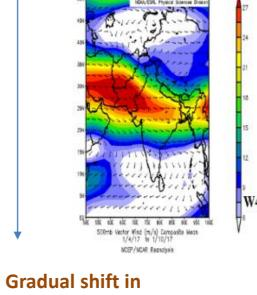
Ground Measurements/Data Sources:

Parameters	Instrument
Size distribution (0.3-20µm)	GRIMM 1.108
Ozone monitoring	Model 205 dual beam Ozone monitor (2B technologies)
Black Carbon Concentration	Micro Aeth (AE51)
SMPS, Nano particle sizer • Size distribution (>14nm) • Size distribution (0.3 - 10µm)	TSI SPMPS 3910OPS Model 3330
Meteorological Parameters	Boundary Layer Height (ERA interim) Wind speed/ Wind direction (Campbell Scientific AWS) Temperature/ Humidity (weatherunderground)

RESULTS



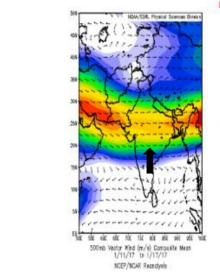
- 1. Time series of PM and O₃
- 3. Polar plot PM and O₃ 2. Diurnal Variation of PM and O₃ 5. PSCF distribution during Dec/Jan 2016 January -2017

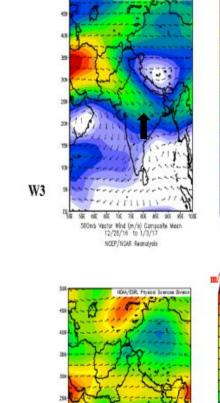


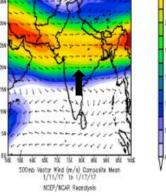
500mb wind from

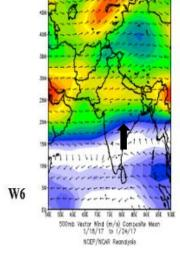
westerly to south

westerly









4. 500mb wind vector

CONCLUSIONS

- The air quality over Pokhara is poor, exceeding the WHO guidelines throughout the sampling period.
- Temporal variation of fine particulate matter indicates local emission with low winds influencing PM_{25} and PM_{1} .
- Variation in PM₁₀ was, regional transport of coarse particles.
- PSCF and CWT analysis indicates transboundary (across India-Nepal border) local sources regions contributing to PM_{2.5} deposition in PV.

Acknowledgments

This study is conducted in collaboration with the Ministry of Forests and Environment, Nepal as a contribution to Project SusKat led by IASS. This work was hosted by IASS Potsdam, with financial support provided by the Federal Ministry of Education and Research of Germany (BMBF) and the Ministry for Science, Research, and Culture of the State of Brandenburg (MWFK).

The IASS is sponsored by





